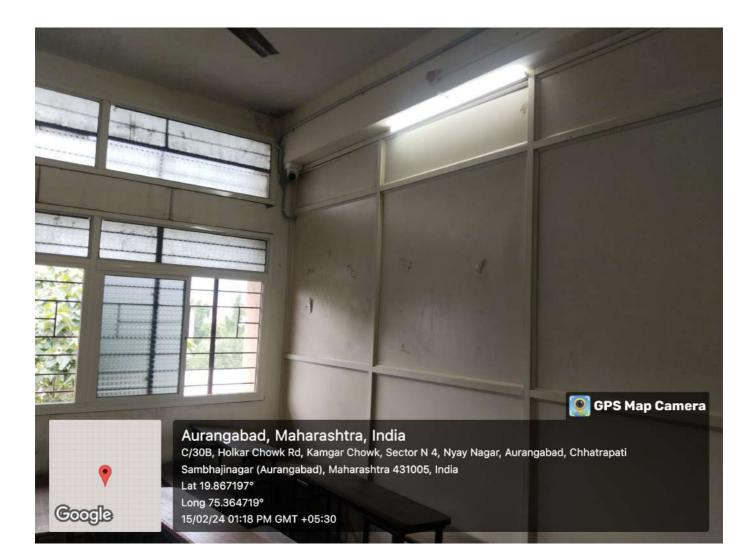


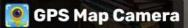
7.1.2 Use of LED bulbs/ power efficient equipment












RECORD ROOM



Chhatrapati Sambhajinagar (Aurangabad), Maharashtra, India N4-D36, Kamgar Chowk, Sector N 4, Cidco, Chhatrapati Sambhajinagar (Aurangabad), Maharashtra 431003, India Lat 19.867573° Long 75.365753° 19/03/24 09:14 AM GMT +05:30





Chhatrapati Sambhajinagar (Aurangabad), Maharashtra, India N4-D36, Kamgar Chowk, Sector N 4, Cidco, Chhatrapati Sambhajinagar (Aurangabad), Maharashtra 431003, India Lat 19.867573° Long 75.365753° 19/03/24 09:13 AM GMT +05:30



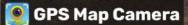
Chhatrapati Sambhajinagar (Aurangabad), Maharashtra, India N4-D36, Kamgar Chowk, Sector N 4, Cidco, Chhatrapati Sambhajinagar (Aurangabad), Maharashtra 431003, India Lat 19.8676° Long 75.365768° 19/03/24 09:13 AM GMT +05:30

🧕 GPS Map Camera

🚺 GPS Map Camera



Chhatrapati Sambhajinagar (Aurangabad), Maharashtra, India N4-D36, Kamgar Chowk, Sector N 4, Cidco, Chhatrapati Sambhajinagar (Aurangabad), Maharashtra 431003, India Lat 19.8676° Long 75.365768° 19/03/24 09:13 AM GMT +05:30





Chhatrapati Sambhajinagar (Aurangabad), Maharashtra, India N4-D34, Kamgar Chowk, Sector N 4, Cidco, Chhatrapati Sambhajinagar (Aurangabad), Maharashtra 431003, India Lat 19.867686° Long 75.365716° 19/03/24 09:07 AM GMT +05:30

KIRLOSKAR